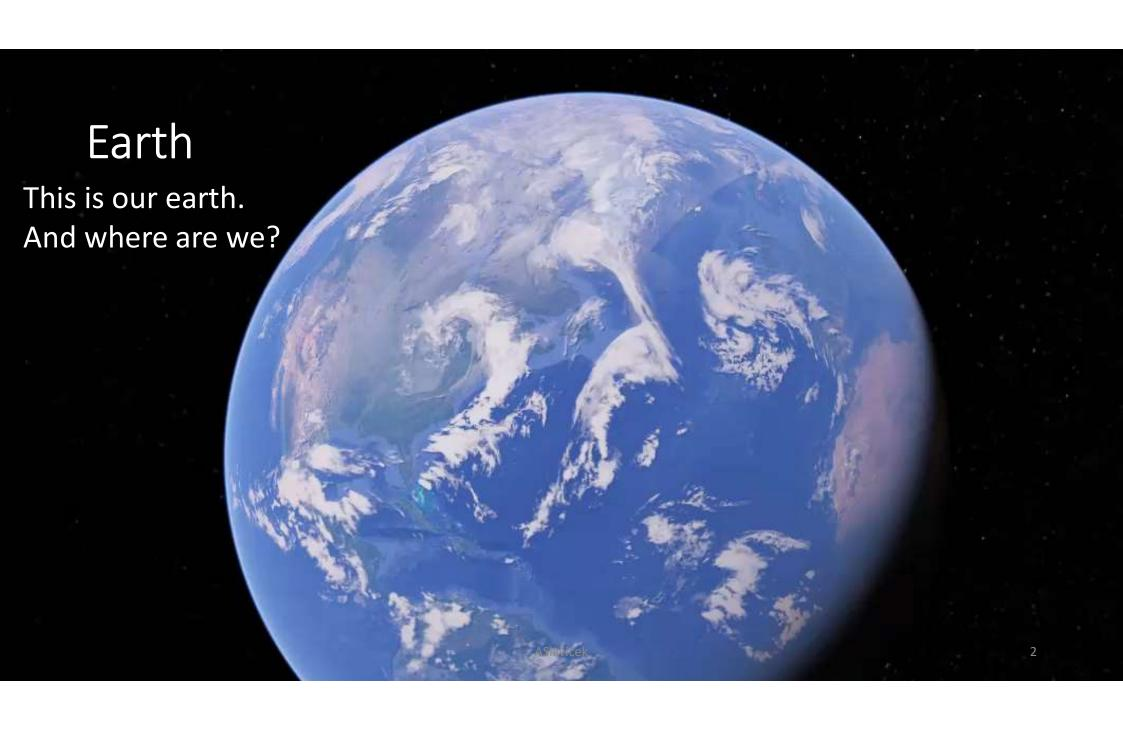
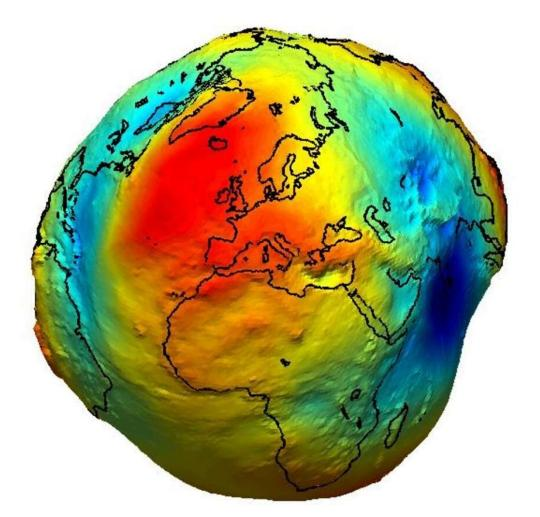
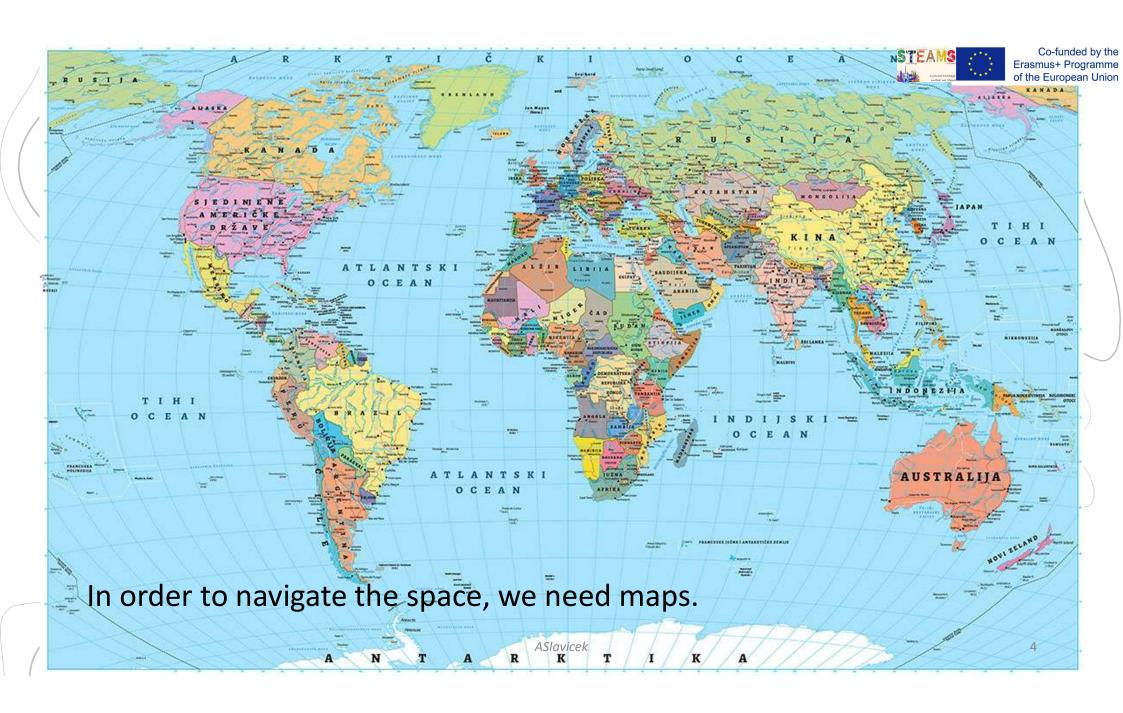
# Geodezija & Geodetska škola, Zagreb



## True shape of the earth.







### True size of some countries

World Mercator projection with country going to true size





### Who makes the maps?

#### Surveyors

Our school,
Geodetska škola,
Zagreb, educates
students for the
profession of
geodesy and
geoinformatics
technician.





### What is geodesy?

Geodesy is a branch of applied

mathematics and earth sciences, is the scientific discipline that deals with measurement and representation of the Earth.

Where does the word "Geodesy" come from?

 Geodesy came from the Greek word "Geodaisia", literally "division of the Earth".



ASlavicek //

### How was the Earth seen in the Hellenic world?




 The Earth was seen as a flat disc advocated by Homer and spherical body postulated by Pythagoras, an idea supported later by Aristotle.

The Hellenic World, 507 BCE and 323 BCE.

### The earth is round

Humans have known that Earth is round for more than 2,000 years!







Alexandria

© Encyclopædia Britannica, Inc.

He managed to calculate the distance around the Earth (circumference) in the 3rd C BC with high precision.

Syene

### What is surveying?

• Surveying or land surveying is the technique, profession and science of accurately **determining** the **position of points** and the distances and angles between them, commonly practiced by surveyors.







### What is surveying?



• These points are often used to establish **maps** and **boundaries** for ownership, locations or other purpose required by government or civil law, such as property sales.


ASlavicek // 12

# What do surveyors use?

 Surveyors use elements of mathematics, physics, engineering and the law.

#### • STEAMS





### Surveying equipment?

 Total stations, robotic total station, GPS receivers, prisms, 3D scanners, radios, handheld tablets, digital levels, drone, and surveying software.







Calculating coordinates
– every-day reality of our students



															000	br. br. 1
	Broj točke	Prijelomni i vezni kutovi β <sub>n</sub>			Smjerni kutovi $ u_n = \nu_{n-1} + \beta_n \pm 180^\circ $			Duljine d <sub>n</sub>	$\Delta E'_n = d_n \cdot \sin \nu_n$		$\Delta N'_n = d_n \cdot \cos \nu_n$		E <sub>n</sub>		N <sub>π</sub>	Broj točke
	PT83	268	57	33		- 1						The state of the s	460	,181.95	5,070,102.56	PT83
	PT82	199	42	0.1	268	57	33			VEI (cm)	,	VN/(cm)	450	782.35	5.070.095.30	PT82
5	- Control			0.1	288	40	06	243.13		-230.34	77.82			-230.35	77.81	5-01-5-0
	101	291	02	30	20		20	404.00		-1.1		-0.9	458	122.65	5,070,173.11	101
	102	228	43	31	39	42	36	191.99		122.66 -0.8		147.70 -0.5	459.674.6		147.69 5.070.320.80	
	102		42	0.1	88	26	07	114.35		114.31	3.12		400	114.30	3.12	1,11,11
	G4051			52					-0.6		-0.5	459,788.95		5,070,323.92	G405	
				0.1	72	08 59		112.56	8		2		107.14		34.50	18230
	K	96	26	09	o toward	1000	in the second	110000000		-0.2		-0.2	459	,896.09	5,070,358.41	K
4	***		330	0.1	348	35	08	38.72		-7.66	37.95			-7.66	37.95	72
	A	112	11	0.1	280	46	21	92.91		-0.5 -91.27	-0.4 17.37 -0.7		458	-91.28	5,070,396.37 17.36	Α
	106	257	17	40	200	40	21	32.31		-0.8			459	9,797.14	5,070,413.73	106
	2.58(1)		18500	0.1	358	04	01	147.94		-4.99	147.86		-5.00		147.85	1.0.5.30
	107	255	29	37		- 1	- 1			-1.1	-0.9		459,792.15		5,070,561.58	107
				0.1	73	33	38	194.53		186.58	55.05		186.57		55.04	
	108	148	11	53		45		405.07		-0.8	-0.8 101.20		459,978.71		5,070,616.62	108
	PT201	45	26	0.1	41	45 31		135.67	90.36		101.20		90.35 460,069.06		101.20 5,070,717.82	PT20
	1 1201	73		0.5	267	11	36					400,003.00		0,070,777.02	, 120	
	PT202					1	-						459,613.99		5,070,695.51	PT20
		8			10							9				
							- 0		0			į,				
		, e		i	i	- 8			2.10	220.72	3.1	600.50				
	AS	10		I	1	1			=     T=	286.78	=  T=	622.58	Dozvoljena	Δ8 = 60°√	11	AC) 1
100	HO	1		ļ i			1-01	4074.00	J 25 0	286.71	0.0	622.52	odstupanja	$\Delta \beta = 45^{\circ} $	$\overline{n}$	ASlavio
50	1=	267	11	35	0	- 0	[d] =	1271.80	fg=	-0.07 fa=	f <sub>N</sub> =	-0.06	za kutove	Δβ = 20"√		0.05
	1= T=		10000				- 6		10	70.45	0.09	2. kat	Dozvoljena $\Delta_{fdH} = 0.00$		$0.035\sqrt{[d]} + 0.0002[d]$	
	120	267	11	36	∆8" =	142 "	01 9		Q.	$\Delta_{ld}$ =	0.59	2. KBI			$0045\sqrt{[d]} + 0,0003[d]$ $0060\sqrt{[d]} + 0,0004[d]$	
	fg= Vg = fg/n		00	01	Δβ =	142 "	8 <u>[</u>						pogreška		0060 \ [d] + 0,0004[d] 0010 \ \[d] + 0,00012[	



# Geodetska škola Zagreb

- only geodetic school in the Republic of Croatia
- four-year vocational school
- geodesy and geoinformatics technician

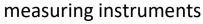


ASlavicek // 16



# Equipment and activities at school









four computer classrooms






xolunteer club



sports club



# School projects











- Erasmus+
- World Skills Croatia
- e-Škola
- The GLOBE program
- This is our time
- GRASS Grading Soft Skills

•

ASlavicek

18











STEAMS - facebook

#### **STEAM Strengthens European Cultural Heritage**

1.9.2020.-31.8.2022./31.8.2023.

STEAM IN HERITAGE

Home About Schools Project Meeting Students Documentation Contact









# World Skills Croatia

State competition in Geodesy

































Co-funded by the Erasmus+ Programme of the European Union




# School projects



e-Škole















# Welcome STEAMERS!





Co-funded by the



# Thank you for attention!

By the way, do you know that the fountain pen was patented by a Croatian Slavoljub Penkala?